







## **Issues for Towns/Cities**

- Surge Capacity
- Quarantine
- Risk Communications
- Protecting First Responders



## Vaccine Distribution Center





# Special Populations





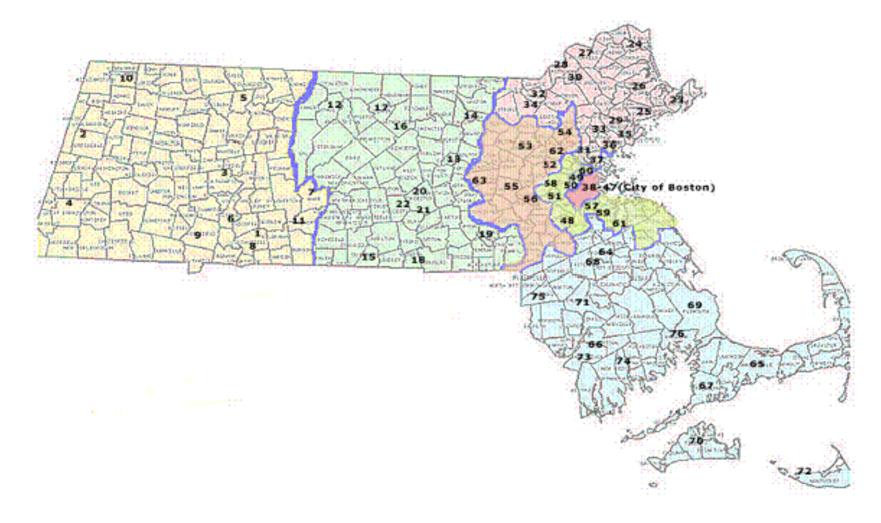
© 2002 National Geographic Society. All rights reserved.

NATIONALGEOGRAPHIC.COM

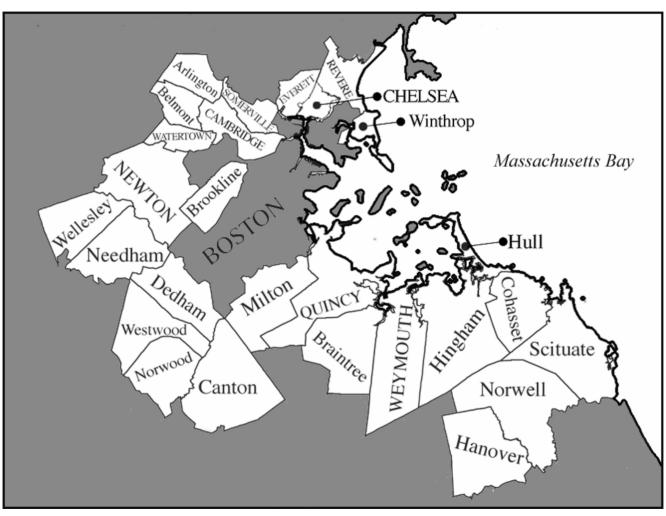




## MDPH Emergency Preparedness Regions



## **Overview of Region 4B**



# What We've Done So Far

- Monthly networking meetings
- Local allocations \$\$\$
- Collaborations with hospitals
- Evaluation of training needs
- Evaluation of resource needs and assets
- Developed plans
- Conducted drills

## **Regional Flu Clinics**



# **Problems of Working Together**

- Liability
- Who is in charge
- Resource Variability



#### ARE WE READY???





- Most towns have plans
- Identified dispensing sites
- Pandemic flu drills
- 24-7 response system
- Developing relationships with other responders



- Not enough staffing for long term
- Not enough \$\$ to build capacity
- Relationships with other responders are weak
- SUSTAINABLE???

#### Work Ahead for Massachusetts

- Implement mutual aid
- Increase resources to local towns
- Encourage joint planning between towns
- Encourage health dept./ hospital planning
- Understand role of local public health
- Integrate locals in federal and statewide planning



#### ARE WE READY?

